

The Office of Greenways and Trails was established to fulfill the Florida Greenways and Trails Act...

To ... "conserve, develop and use the natural resources of this state for healthful and recreational purposes".

Florida Greenways and Trails Act, Chapter 260, Florida Statutes (F.S.)







FLORIDA DEPARTMENT OF ENVIRONMENTAL PROTECTION

Florida Greenways and Trails Council (FGTC)

- Established in Chapter 260.0142, F.S.
- **Advises** the department on greenway and trail related issues.
- Promotes intergovernmental cooperation and private partnerships for developing the greenways and trails system.
- Recommends **priorities** for critical links in developing and managing the system.





3



THE OFFICE OF GREENWAYS AND TRAILS

FLORIDA DEPARTMENT OF ENVIRONMENTAL PROTECTION

Florida's Greenways and Trails System Includes:

- 1,500-mile Florida National Scenic Trail.
- 1,515-mile Florida Circumnavigational Saltwater Paddling Trail.
- 250-mile Florida Coast-to-Coast Trail.
- 260-mile St. Johns River-to-Sea Loop.
- 270-mile Gulf Coast Trail.

... And much more.



FLORIDA DEPARTMENT OF ENVIRONMENTAL PROTECTION

Florida's Designated **Trail Towns**

- Dunedin
- Titusville
- Malabar

- Inverness
- Deltona
- Everglades City
- Winter Garden
- Vilano BeachClermontDepot Park,Gainesville Clermont
 DeBary

 - Winter Haven



- Capital Cascades Corridor, Tallahassee
- Milton
- Sopchoppy
- White Springs





THE OFFICE OF GREENWAYS AND TRAILS

FLORIDA DEPARTMENT OF ENVIRONMENTAL PROTECTION

Trail Town Goals:

- Enhance the quality of Florida's trail experience.
- Promote tourism and growth of Florida's trails and throughway towns.
- Increase the amount and frequency of trail users in Florida.
- Engage citizens with Florida's trail system through active community participation.






FLORIDA DEPARTMENT OF ENVIRONMENTAL PROTECTION

What Makes a Trail Town?

 A portal, gateway or hub to a regional or priority trail or trail system.



7

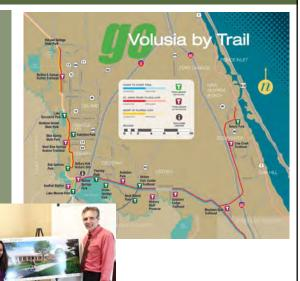


THE OFFICE OF GREENWAYS AND TRAILS

FLORIDA DEPARTMENT OF ENVIRONMENTAL PROTECTION

What Makes a Trail Town?

- Trails and greenway action plan.
- Shared vision.
- Local business support Trail Town business pledge.
- Social infrastructure.



Ω

FLORIDA DEPARTMENT OF ENVIRONMENTAL PROTECTION

What Makes a Trail Town?

- Trail-related services and businesses such as:
 - Shuttles.
 - Supplies and gear for hiking, biking, paddling or horseback riding.
 - Rentals of canoes, kayaks or bikes.



9



THE OFFICE OF GREENWAYS AND TRAILS

FLORIDA DEPARTMENT OF ENVIRONMENTAL PROTECTION

What Makes a Trail Town?

- Amenities for trail users that are safe and easily accessible such as:
 - Lodging.
 - Restaurants.
 - Points of Interestmuseums, retail shops, etc.











THE OFFICE OF GREENWAYS AND TRAILS FLORIDA DEPARTMENT OF ENVIRONMENTAL PROTECTION

What Makes a Trail Town?

• Clear directional signage on and to the trail.







11



THE OFFICE OF GREENWAYS AND TRAILS FLORIDA DEPARTMENT OF ENVIRONMENTAL PROTECTION

What Makes a Trail Town?

- "Trail friendly" experience with knowledgeable citizens who interact with visitors.
- Business owners and employees who can answer trail questions.









FLORIDA DEPARTMENT OF ENVIRONMENTAL PROTECTION

What Makes a Trail Town?

 A variety of community events/competitions that promote the outdoors or involve local trails.









13



THE OFFICE OF GREENWAYS AND TRAILS

FLORIDA DEPARTMENT OF ENVIRONMENTAL PROTECTION

What Makes a Trail Town?

- Provides a "sense of place"
 - Local citizens willing to share culture, history, and stories.
- Local trail users and local trail promotion.
- "Trail Champions" standout citizen supporters.







FLORIDA DEPARTMENT OF ENVIRONMENTAL PROTECTION

Interested in becoming a Trail Town?

 Interested communities should contact their OGT Regional Coordinator and complete the Trail Town Self-Assessment found at www.floridadep.gov/ogt.





15



THE OFFICE OF GREENWAYS AND TRAILS

FLORIDA DEPARTMENT OF ENVIRONMENTAL PROTECTION

The Trail Town Process:

Trail Town Questionnaire

We the left inscended it will be will benefiting the questionnee.

Yrail

What types of their connect to any are located way year town? Policing billing, pankling, shared tox non-neutron, and it can represent on the 3

List any neighboring trails and their proximity to your town.

Under any neighboring trails and their proximity to your town.

 Interested communities review the Trail Town Self-Assessment and complete the Questionnaire.



 OGT staff conduct a site visit with local trail advocates and planners after receiving an application.



3. After a town is approved, the Designation is presented to the Florida Greenways and Trails Council for official recognition.





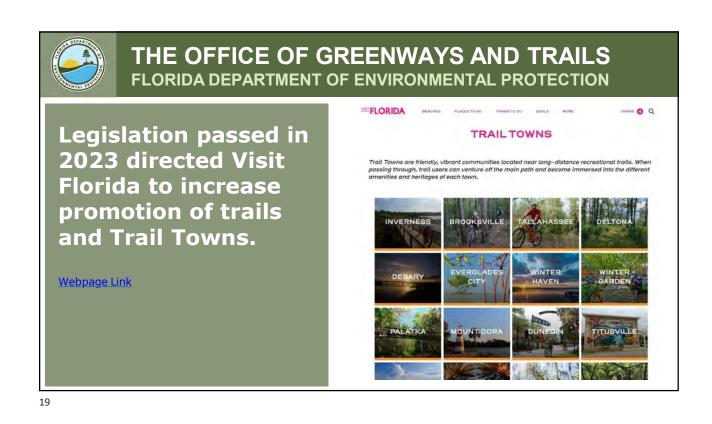
The Trail Town Process















Designation Program

- · Land trails, greenways, blueways, and sites across the state can be designated as part of the Florida Greenways and Trails System (FGTS) through an application process and voluntary landowner agreement.
- Lands may be public or private.
- Paddling trails are included.

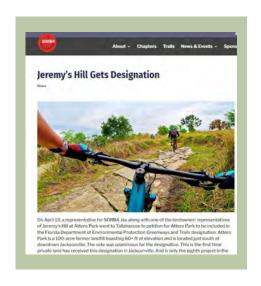






Purpose of Designation

- Further the goals and objectives of the FGTS, creating an **interconnected system**.
- Encourage voluntary partnerships in conservation, development, and management of the system's many pieces.
- Provide recognition for individual pieces of the system and partners involved.
- Raise public awareness of the conservation and recreation benefits of the system.



23



Basic Criteria

• A designated land or waterway must protect and/or enhance natural, recreational, cultural or historic resources.

AND

• Provide linear open space, a hub or a site.

OR

• Promote connectivity between or among conservation lands, communities, parks, other recreational facilities, cultural sites, or historic sites.

FLORIDA DEPARTMENT OF ENVIRONMENTAL PROTECTION

Paddling Trail Criteria

- Local, regional or state entity agrees to be the manager of the trail in terms of development and long-term maintenance. The manager must agree to monitor the trail at least once a year.
- At least three miles in length.
- · Adequate public access.
- Adequate information is provided in terms of difficulty, mileage, safety considerations and environmental conditions.
- Campsites and overnight stops are only required when public access points are further than 20 miles apart so that paddlers can complete day trips in a reasonable amount of time.



25



Benefits of Designation

- Gives public recognition to local greenway and trail projects.
- Private landowners receive liability protection.
- Lands and waterways receive additional consideration in some acquisition and grant programs, such as the Florida Communities Trust Land Acquisition Program, the Recreational Trails Grant

Name	Guide	Story Map
Putnam County Blueways	External Link	
Pellicer Creck	Exitating Guide	Section 2 and
Bolow Creek	Panisitive Guide	institutes
Tomoka Mivet	Elidanos Guida	Sectional
Spruce Creek	Participa Great	Stratistics
St. Johns River Blueway	Padding Guide and Data Block	Seettistral
Weklya Kiver/Rock Springs Run	Profesion Guide	Sectional
Econlockhatzfiee River	Paddime Guide	Seethis I/A/I
Strage Over	External Link - Laurett/para info	External link - pariming goods

Program (RTP), and the Florida Recreation Development Assistance Program (FRDAP).

 Paddling trails included in OGT regional story maps. Paddling guides created as needed/able.

